Miner County AND AUGIO N

160 Acres

Wednesday

February 5th

at 11:00 AM

OWNER:

MERLIN LOUDENBURG GRANTOR TRUST



44628 SD HWY 44, Marion SD

phone: 800-251-3111

web: wiemanauction.com

fax: 605-648-3102

"We Sell The Earth And Everything On It!"

160 ACRES MINER COUNTY FARMLAND AT AUCTION

In order to settle the Merlin Loudenburg Estate, we will sell the following land at public auction at the Canova American Legion located at 129 Main St. W, Canova, SD on:

WEDNESDAY, FEBRUARY 5TH 11:00 AM

This tract consists of 160 acres of unimproved farmland. The FSA Office indicates there is 127.37 acres tillable and the balance in trees, grass, waterway and ROW. The land lays level to gently rolling and the predominate soil types are Houdek-Stickney-Tetonka complex, Clarno-Stickney-Tetonka complex, and Clarno-Bonilla loam. The tillable acres have a soil productivity index rating of 71.2. An older cattle shed is located along the North edge. New buyer will have full possession for 2020! This would make an excellent add on unit for any farmer/investor. The annual real estate taxes are \$2,591.88. We invite you to view this property at your convenience. For Buyer's Info Packet, visit our website www.wiemanauction.com or call 800-251-3111 and we will send one.

LAND LOCATION: The land is located from Canova, SD, 2 ½ miles East on 242nd St and 1 mile North on 438th Ave.

LEGAL: The N ½ of the N ½, Section 21-105-55, Vermillion Township, Miner County, South Dakota.

TERMS: Cash sale with a 10% nonrefundable down payment the day of the sale and the balance on or before March 13, 2020. A Trustee's Deed will be provided. Title insurance will be utilized with cost split 50/50 between buyer and seller. All of 2019 RE taxes, payable in 2020, will be paid by the seller. All 2020 RE taxes will be the responsibility of the new buyer. The buyer will receive full possession for the 2020 crop year upon final settlement. Sold subject to confirmation by the Trustee. Wieman Land & Auction Co., Inc. is representing the seller in this transaction. Seller does not guarantee the fence lines to be on the exact boundary lines. The property is sold subject to any easements of record. Come prepared to buy!

MERLIN LOUDENBURG GRANTOR TRUST MIKE SCHULZ – TRUSTEE 605-530-5940

Wieman Land & Auction Co., Inc.

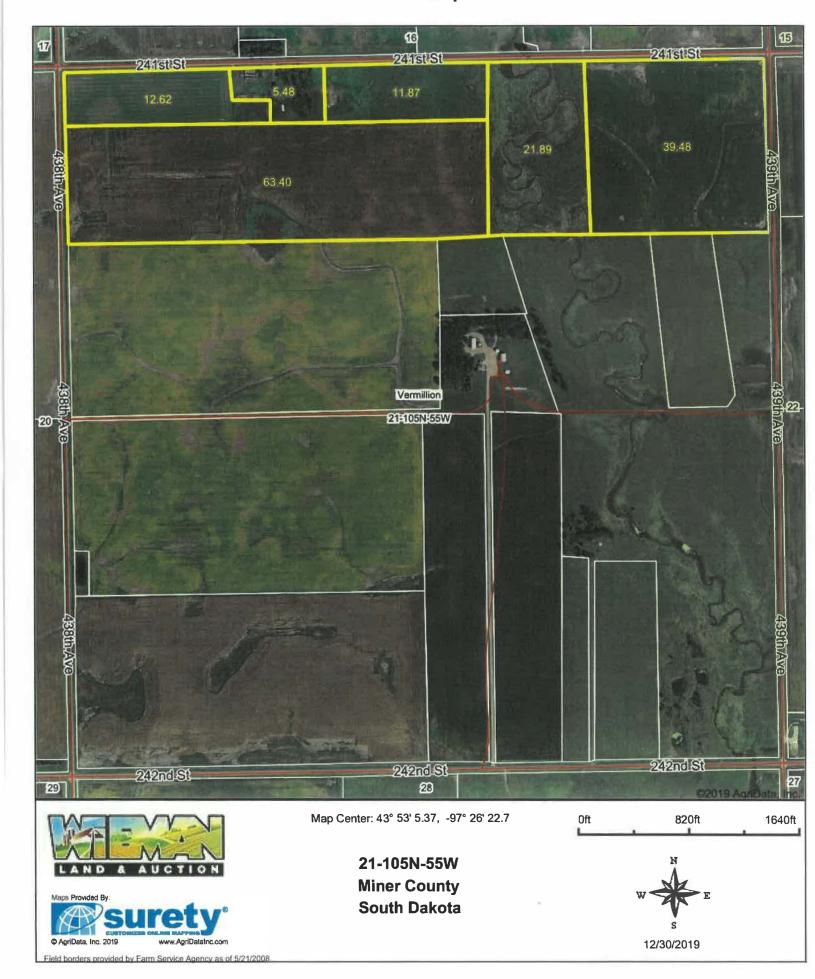
Marion, SD 800-251-3111

Rich, Kevin, Mike, Ryan & Derek Wieman,
Nathan Timmermans & Ron Leitheiser

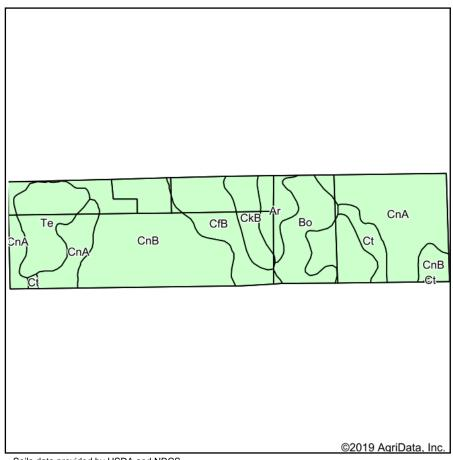
Auctioneers & RE Brokers

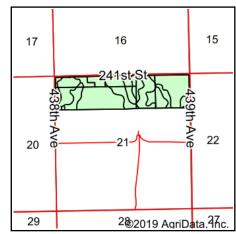
Richard Ericsson
Ericsson Law Office
Madison, SD 605-256-4597
Attorney for the Trust
& Closing Agent

Aerial Map



Soils Map





State: South Dakota

County: Miner

Location: 21-105N-55W
Township: Vermillion
Acres: 154.74
Date: 12/30/2019







Soils data provided by USDA and NRCS.

Aron S	ymbol: SD097, Soil Area Version: 21						
	Soil Description	Acres	Percent of field	Non-Irr Class *c	Productivity Index		
CnA	Houdek-Stickney-Tetonka complex, 0 to 2 percent slopes	48.84	31.6%	IIc	75		
CnB	Clarno-Stickney-Tetonka complex, 0 to 6 percent slopes	44.08	28.5%	lle	69		
CfB	Clarno-Bonilla loams, 1 to 6 percent slopes	14.79	9.6%	lle	84		
Те	Tetonka silt loam, 0 to 1 percent slopes	14.56	9.4%	IVw	56		
Во	Bon loam, channeled, 0 to 2 percent slopes, frequently flooded	13.32	8.6%	VIw	34		
CkB	Clarno-Ethan-Bonilla loams, 1 to 6 percent slopes	7.31	4.7%	lle	78		
Ar	Arlo clay loam	6.93	4.5%	IVw	44		
Ct	Crossplain-Tetonka complex	4.91	3.2%	llw	72		
	Weighted Average						

 $^{^\}star c:$ Using Capabilities Class Dominant Condition Aggregation Method Soils data provided by USDA and NRCS.



Miner County, South Dakota



Cropland Wetland Determination Identifiers PLSS

Restricted Use

/ Non-Cropland

Limited Restrictions

Exempt from Conservation Compliance Provisions

21-105N-55W-Miner

Farm 4595

United States Department of Agriculture (USDA) Farm Service Agency (FSA) maps are for FSA Program administration only. This map does not represent a legal survey or reflect actual ownership; rather it depicts the information provided directly from the producer and/or Netional Agricultural Imagery Program (NAIP) imagery. The producer accepts the data 'as is' and assumes all risks associated with its use. USDA-FSA assumes no responsibility for actual or consequential damage incurred as a result of any user's reliance on this data outside FSA Programs. Welland identifiers do not represent the eize, shape, or specific deministion of the area. Refer to your original determination (CPA-026 and attached maps) for exact boundaries and determinations or contact USDA Natural Resources Conservation Service (NRCS).

SOUTH DAKOTA

MINER

United States Department of Agriculture Farm Service Agency

FARM: 4595 Prepared: Jan 6, 2020

Crop Year: 2020

Form: FSA-156EZ

See Page 2 for non-discriminatory Statements.

Abbreviated 156 Farm Record

Operator Name

Farms Associated with Operator:

CRP Contract Number(s)

None

Recon ID

: None

ARCPLC G/I/F Eligibility

Eligible

				Farm Land	Data				
Farmland	Cropland	DCP Cropland	WBP	WRP	CRP	GRP	Sugarcane	Farm Status	Number Of Tracts
154.74	127.37	127.37	0.00	0.00	0.00	0.00	0.00	Active	1
State Conservation	Other Conservation	Effective DCP Cropland	Double Cropped		MPL	Acre Election	EWP	DCP Ag.Rel. Activity	Broken From Native Sod
0.00	0.00	127.37	0.00		0.00		0.00	0.00	0.00

	Crop Election Choice	
ARC Individual	ARC County	Price Loss Coverage
None	None	None
ARC Individual - Default	ARC County - Default	Price Loss Coverage - Default
None	CORN, SOYBN	None

DCP Crop Data							
Crop Name	Base Acres	CCC-505 CRP Reduction Acres	PLC Yield	HIP			
Com	59.35	0.00	111				
Soybeans	59.35	0.00	34				

TOTAL 0.00 118.70

NOTES

Tract Number

: 8676

Description

: N 1/2 N 1/2 21 105-55 FSA Physical Location : SOUTH DAKOTA/MINER

ANSI Physical Location : SOUTH DAKOTA/MINER

BIA Unit Range Number :

HEL Status

: NHEL: No agricultural commodity planted on undetermined fields

Wetland Status

: Tract contains a wetland or farmed wetland

WL Violationa

: None

Owners

: MERLIN LOUDENBURG GRANTOR TRUST

Other Producers

Recon ID

: None

Tract Land Data									
Farm Land	Cropland	DCP Cropland	WBP	WRP	CRP	GRP	Sugarcane		
154.74	127.37	127.37	0.00	0.00	0.00	0.00	0.00		
State Conservation	Other Conservation	Effective DCP Cropland	Double Cropped	MPL	EWP	DCP Ag. Rel Activity	Broken From Native Sod		
0.00	0.00	127.37	0.00	0.00	0.00	0.00	0.00		



Miner County AND AUGION

160 Acres



Cash sale with a 10% nonrefundable down payment the day of the sale and the balance on or before March 13, 2020. A Trustee's Deed will be provided. Title insurance will be utilized with cost split 50/50 between buyer and seller. All of 2019 RE taxes, payable in 2020, will be paid by the seller. All 2020 RE taxes will be the responsibility of the new buyer. The buyer will receive full possession for the 2020 crop year upon final settlement. Sold subject to confirmation by the Trustee. Wieman Land & Auction Co., Inc. is representing the seller in this transaction. Seller does not guarantee the fence lines to be on the exact boundary lines. The property is sold subject to any easements of record. Come prepared to buy!

Wednesday

February 5th

at 11:00 AM



44628 SD HWY44, Morion SD

web: wiemarauction.com

fax: 605-648-3102

phone: 800-251-3111

"We Sell The Earth And Everything On It!"